## Appendix A:

The EDR Project Site: Aerial Photos and Historical Maps

## Proctor Project, CASTRO Valley, CA

4651 Proctor Road Castro Valley, CA 94546

Inquiry Number: 3298537.4

April 11, 2012

# The EDR Aerial Photo Decade Package



### **EDR Aerial Photo Decade Package**

Environmental Data Resources, Inc. (EDR) Aerial Photo Decade Package is a screening tool designed to assist environmental professionals in evaluating potential liability on a target property resulting from past activities. EDR's professional researchers provide digitally reproduced historical aerial photographs, and when available, provide one photo per decade.

When delivered electronically by EDR, the aerial photo images included with this report are for ONE TIME USE ONLY. Further reproduction of these aerial photo images is prohibited without permission from EDR. For more information contact your EDR Account Executive.

Thank you for your business.
Please contact EDR at 1-800-352-0050
with any questions or comments.

#### **Disclaimer - Copyright and Trademark Notice**

This Report contains certain information obtained from a variety of public and other sources reasonably available to Environmental Data Resources, Inc. It cannot be concluded from this Report that coverage information for the target and surrounding properties does not exist from other sources. NO WARRANTY EXPRESSED OR IMPLIED, IS MADE WHATSOEVER IN CONNECTION WITH THIS REPORT. ENVIRONMENTAL DATA RESOURCES, INC. SPECIFICALLY DISCLAIMS THE MAKING OF ANY SUCH WARRANTIES, INCLUDING WITHOUT LIMITATION, MERCHANTABILITY OR FITNESS FOR A PARTICULAR USE OR PURPOSE. ALL RISK IS ASSUMED BY THE USER. IN NO EVENT SHALL ENVIRONMENTAL DATA RESOURCES, INC. BE LIABLE TO ANYONE, WHETHER ARISING OUT OF ERRORS OR OMISSIONS, NEGLIGENCE, ACCIDENT OR ANY OTHER CAUSE, FOR ANY LOSS OF DAMAGE, INCLUDING, WITHOUT LIMITATION, SPECIAL, INCIDENTAL, CONSEQUENTIAL, OR EXEMPLARY DAMAGES. ANY LIABILITY ON THE PART OF ENVIRONMENTAL DATA RESOURCES, INC. IS STRICTLY LIMITED TO A REFUND OF THE AMOUNT PAID FOR THIS REPORT. Purchaser accepts this Report AS IS. Any analyses, estimates, ratings, environmental risk levels or risk codes provided in this Report are provided for illustrative purposes only, and are not intended to provide, nor should they be interpreted as providing any facts regarding, or prediction or forecast of, any environmental risk for any property. Only a Phase I Environmental Site Assessment performed by an environmental professional can provide information regarding the environmental risk for any property. Additionally, the information provided in this Report is not to be construed as legal advice.

Copyright 2012 by Environmental Data Resources, Inc., All rights reserved. Reproduction in any media or format, in whole or in part, of any report or map of Environmental Data Resources, Inc., or its affiliates, is prohibited without prior written permission.

EDR and its logos (including Sanborn and Sanborn Map) are trademarks of Environmental Data Resources, Inc. or its affiliates. All other trademarks used herein are the property of their respective owners.

### **Date EDR Searched Historical Sources:**

Aerial Photography April 11, 2012

## **Target Property:**

4651 Proctor Road


Castro Valley, CA 94546

<u>Year</u>	<u>Scale</u>	<u>Details</u>	<u>Source</u>
1939	Aerial Photograph. Scale: 1"=555'	Flight Year: 1939	Fairchild
1946	Aerial Photograph. Scale: 1"=655'	Flight Year: 1946	Jack Ammann
1958	Aerial Photograph. Scale: 1"=555'	Flight Year: 1958	Cartwright
1965	Aerial Photograph. Scale: 1"=333'	Flight Year: 1965	Cartwright
1974	Aerial Photograph. Scale: 1"=601'	Flight Year: 1974	NASA
1982	Aerial Photograph. Scale: 1"=690'	Flight Year: 1982	USGS
1993	Aerial Photograph. Scale: 1"=500'	/Composite DOQQ - acquisition dates: 1993	EDR
1998	Aerial Photograph. Scale: 1"=666'	Flight Year: 1998	USGS
2005	Aerial Photograph. Scale: 1"=500'	Flight Year: 2005	EDR
2006	Aerial Photograph. Scale: 1"=500'	Flight Year: 2006	EDR























## Proctor Project, CASTRO Valley, CA

4651 Proctor Road Castro Valley, CA 94546

Inquiry Number: 3298537.5

April 09, 2012

# **EDR** Historical Topographic Map Report



## **EDR Historical Topographic Map Report**

Environmental Data Resources, Inc.s (EDR) Historical Topographic Map Report is designed to assist professionals in evaluating potential liability on a target property resulting from past activities. EDRs Historical Topographic Map Report includes a search of a collection of public and private color historical topographic maps, dating back to the early 1900s.

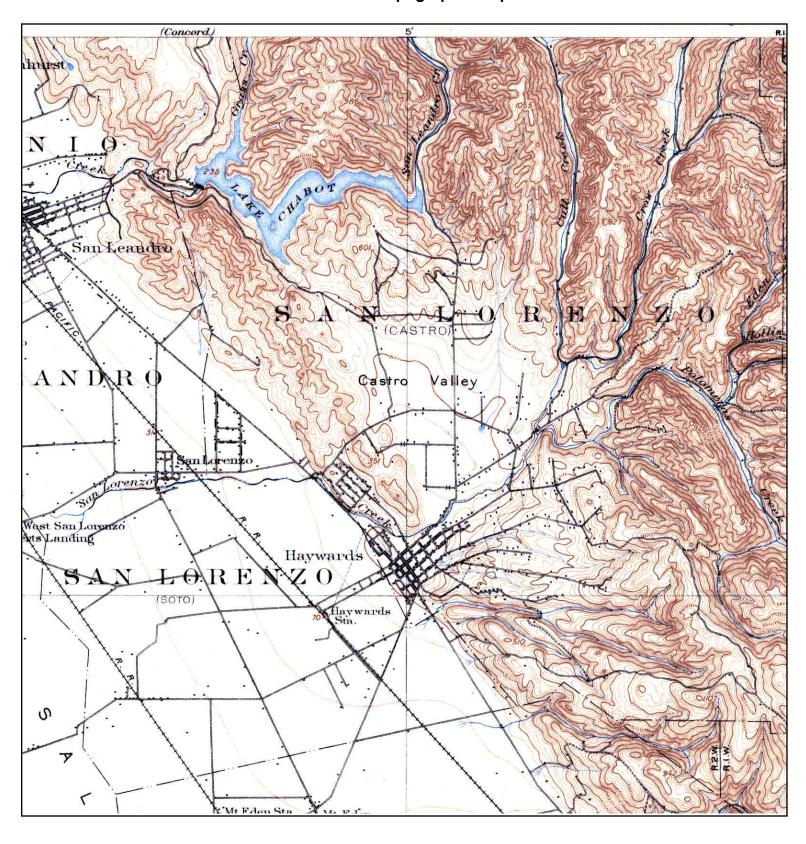
Thank you for your business.
Please contact EDR at 1-800-352-0050 with any questions or comments.

#### **Disclaimer - Copyright and Trademark Notice**

This Report contains certain information obtained from a variety of public and other sources reasonably available to Environmental Data Resources, Inc. It cannot be concluded from this Report that coverage information for the target and surrounding properties does not exist from other sources. NO WARRANTY EXPRESSED OR IMPLIED, IS MADE WHATSOEVER IN CONNECTION WITH THIS REPORT. ENVIRONMENTAL DATA RESOURCES, INC. SPECIFICALLY DISCLAIMS THE MAKING OF ANY SUCH WARRANTIES, INCLUDING WITHOUT LIMITATION, MERCHANTABILITY OR FITNESS FOR A PARTICULAR USE OR PURPOSE. ALL RISK IS ASSUMED BY THE USER. IN NO EVENT SHALL ENVIRONMENTAL DATA RESOURCES, INC. BE LIABLE TO ANYONE, WHETHER ARISING OUT OF ERRORS OR OMISSIONS, NEGLIGENCE, ACCIDENT OR ANY OTHER CAUSE, FOR ANY LOSS OF DAMAGE, INCLUDING, WITHOUT LIMITATION, SPECIAL, INCIDENTAL, CONSEQUENTIAL, OR EXEMPLARY DAMAGES. ANY LIABILITY ON THE PART OF ENVIRONMENTAL DATA RESOURCES, INC. IS STRICTLY LIMITED TO A REFUND OF THE AMOUNT PAID FOR THIS REPORT. Purchaser accepts this Report AS IS. Any analyses, estimates, ratings, environmental risk levels or risk codes provided in this Report are provided for illustrative purposes only, and are not intended to provide, nor should they be interpreted as providing any facts regarding, or prediction or forecast of, any environmental risk for any property. Only a Phase I Environmental Site Assessment performed by an environmental professional can provide information regarding the environmental risk for any property. Additionally, the information provided in this Report is not to be construed as legal advice.

Copyright 2012 by Environmental Data Resources, Inc. All rights reserved. Reproduction in any media or format, in whole or in part, of any report or map of Environmental Data Resources, Inc., or its affiliates, is prohibited without prior written permission.

EDR and its logos (including Sanborn and Sanborn Map) are trademarks of Environmental Data Resources, Inc. or its affiliates. All other trademarks used herein are the property of their respective owners.





TARGET QUAD

NAME: HAYWARDS

MAP YEAR: 1899

SERIES: 15 SCALE: 1:62500 SITE NAME: Proctor Project, CASTRO

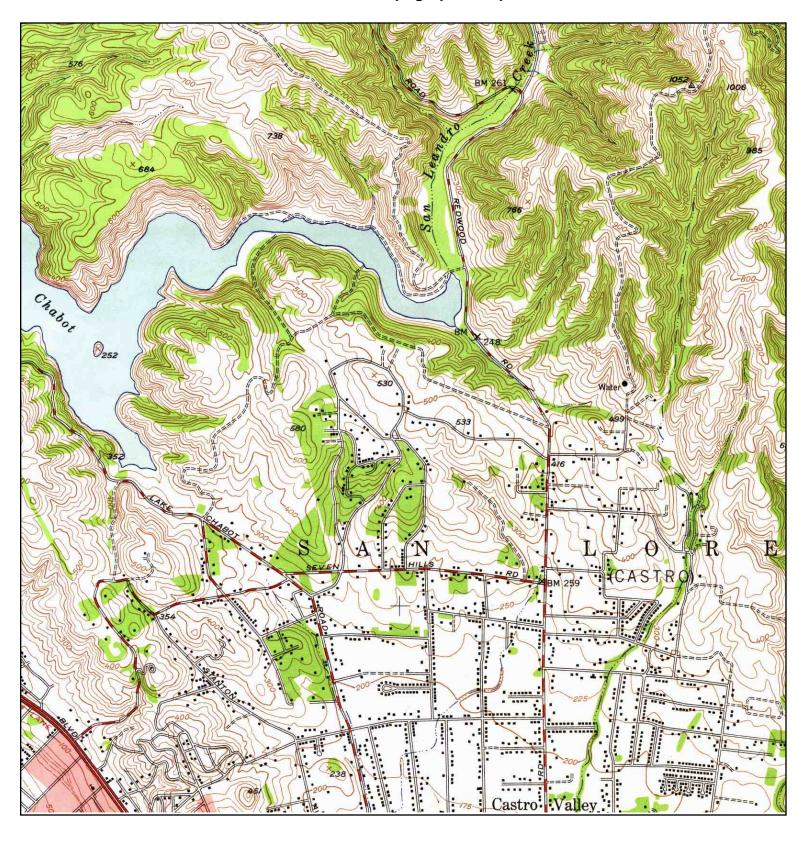
Valley, CA

ADDRESS: 4651 Proctor Road

Castro Valley, CA 94546

LAT/LONG: 37.7191 / -122.083

CLIENT: Oreico
CONTACT: Hue Tran
INQUIRY#: 3298537.5





TARGET QUAD

NAME: HAYWARD MAP YEAR: 1947

SERIES: 7.5 SCALE: 1:24000 SITE NAME: Proctor Project, CASTRO

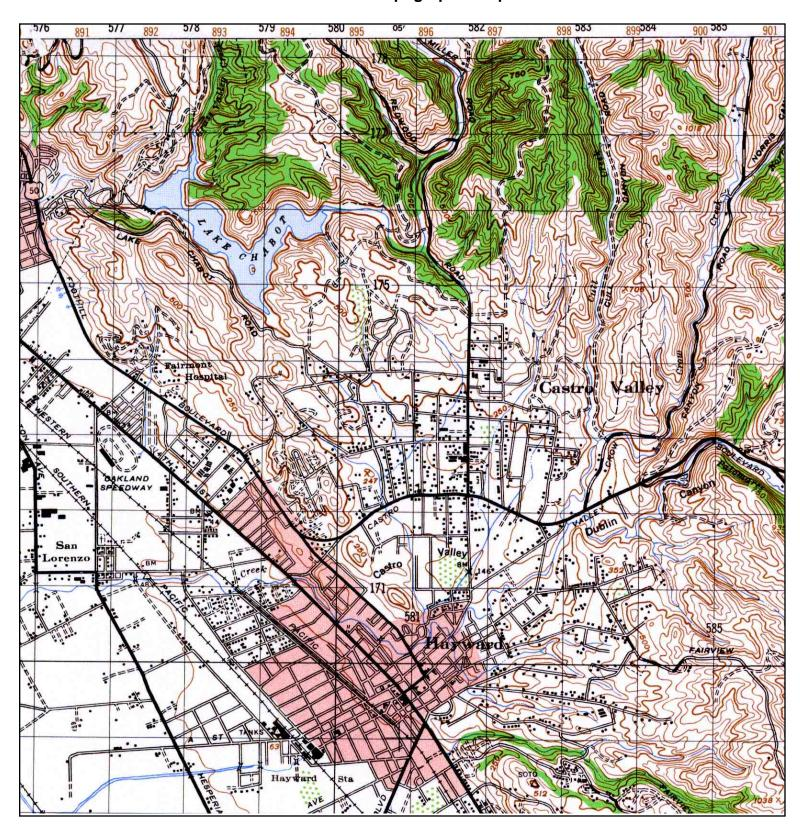
Valley, CA

ADDRESS: 4651 Proctor Road

Castro Valley, CA 94546

LAT/LONG: 37.7191 / -122.083

CLIENT: Oreico CONTACT: Hue Tran INQUIRY#: 3298537.5





TARGET QUAD

NAME: HAYWARD MAP YEAR: 1948

SERIES: 15 SCALE: 1:50000 SITE NAME: Proctor Project, CASTRO

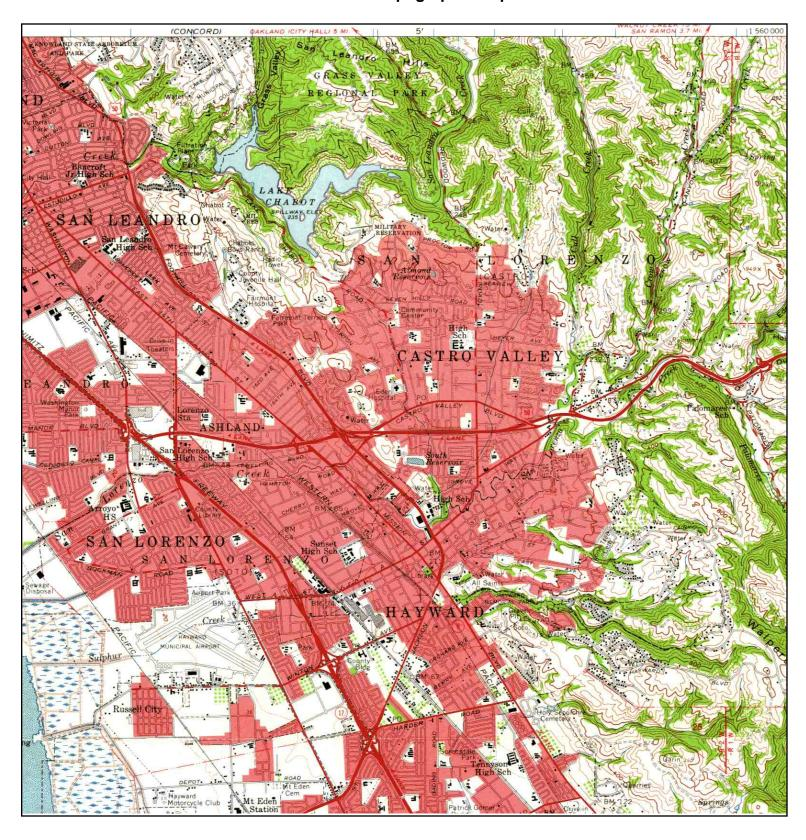
Valley, CA

ADDRESS: 4651 Proctor Road

Castro Valley, CA 94546

LAT/LONG: 37.7191 / -122.083

CLIENT: Oreico CONTACT: Hue Tran INQUIRY#: 3298537.5





TARGET QUAD

NAME: **HAYWARD** MAP YEAR: 1959

SERIES: 15 SCALE: 1:62500 SITE NAME:

LAT/LONG:

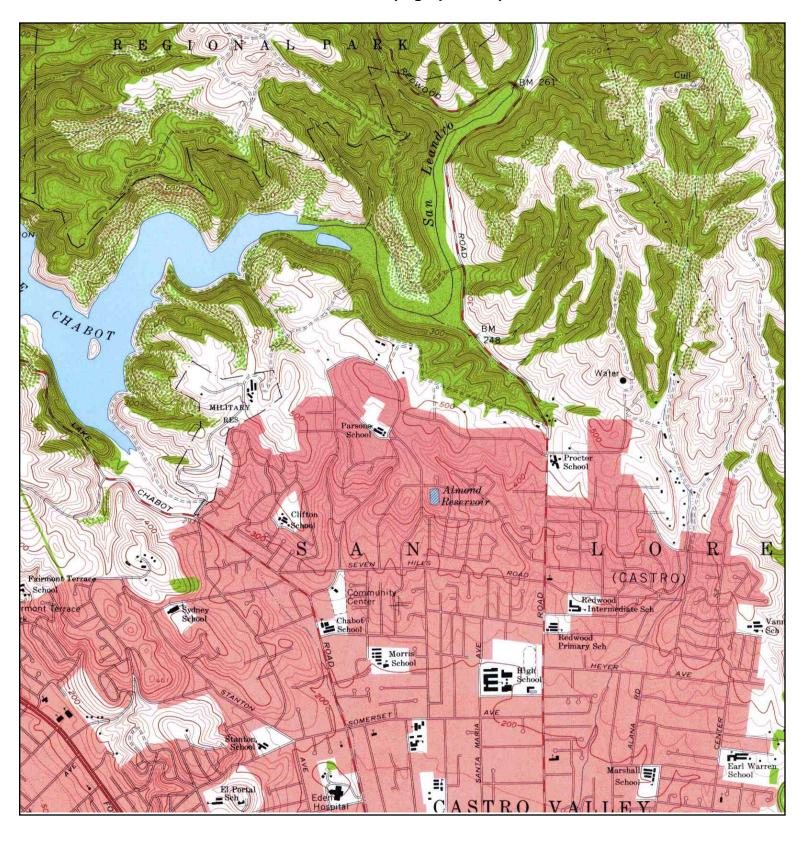
Proctor Project, CASTRO

Valley, CA

ADDRESS: 4651 Proctor Road

Castro Valley, CA 94546 37.7191 / -122.083

CLIENT: Oreico CONTACT: Hue Tran INQUIRY#: 3298537.5





TARGET QUAD

NAME: HAYWARD MAP YEAR: 1959

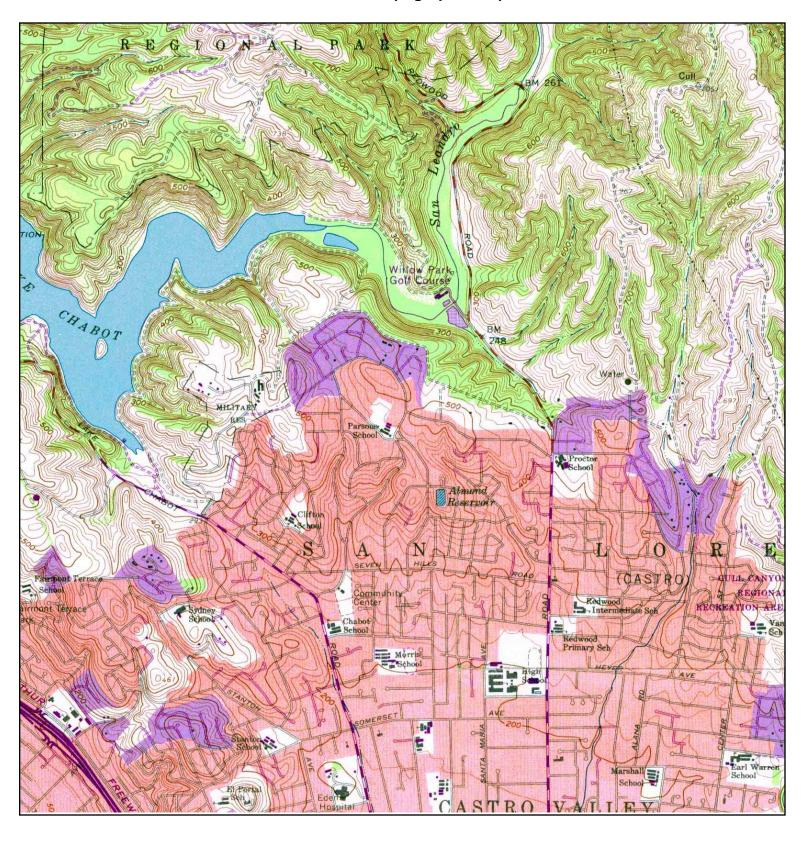
SERIES: 7.5 SCALE: 1:24000 SITE NAME: Proctor Project, CASTRO

Valley, CA

ADDRESS: 4651 Proctor Road

LAT/LONG:

Castro Valley, CA 94546 37.7191 / -122.083 CLIENT: Oreico CONTACT: Hue Tran INQUIRY#: 3298537.5





TARGET QUAD

NAME: HAYWARD MAP YEAR: 1968

PHOTOREVISED FROM:1959

SERIES: 7.5 SCALE: 1:24000 SITE NAME: Proctor Project, CASTRO

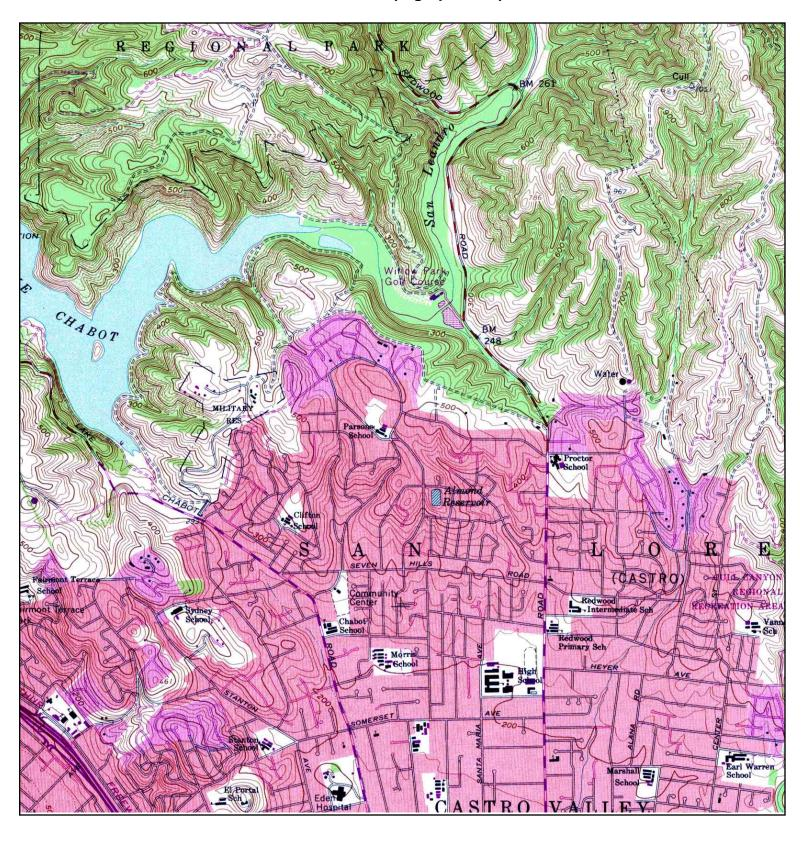
Valley, CA

ADDRESS: 4651 Proctor Road

Castro Valley, CA 94546

LAT/LONG: 37.7191 / -122.083

CLIENT: Oreico
CONTACT: Hue Tran
INQUIRY#: 3298537.5
RESEARCH DATE: 04/09/2012





TARGET QUAD

NAME: HAYWARD MAP YEAR: 1973

PHOTOREVISED FROM: 1959

SERIES: 7.5 SCALE: 1:24000 SITE NAME: Proctor Project, CASTRO

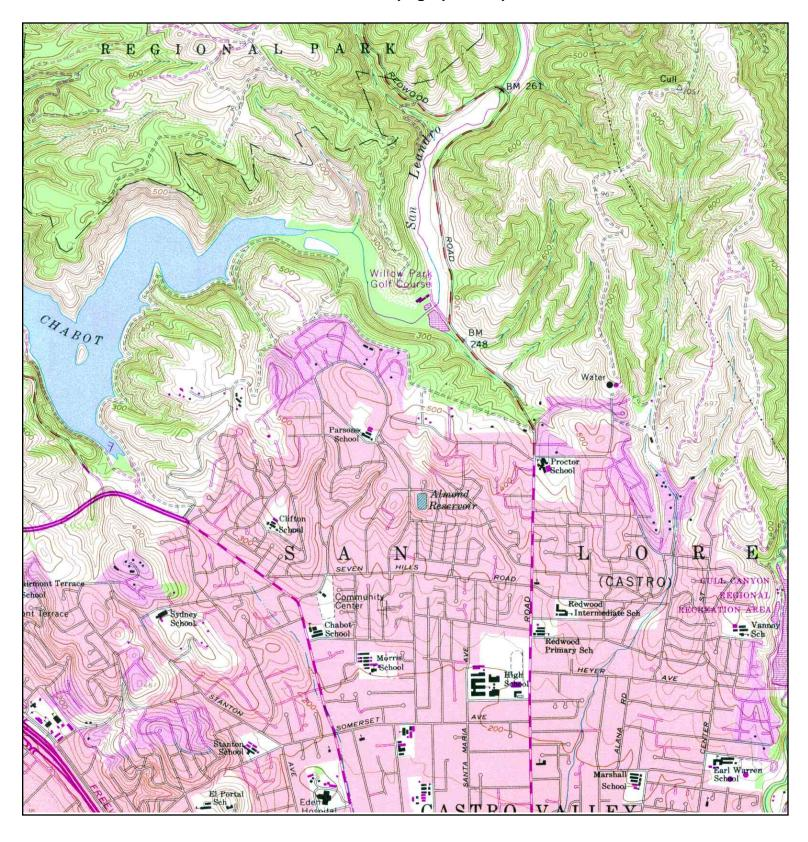
Valley, CA

ADDRESS: 4651 Proctor Road

Castro Valley, CA 94546

LAT/LONG: 37.7191 / -122.083

CLIENT: Oreico
CONTACT: Hue Tran
INQUIRY#: 3298537.5





TARGET QUAD

NAME: HAYWARD MAP YEAR: 1980

PHOTOREVISED FROM:1959

SERIES: 7.5 SCALE: 1:24000 SITE NAME: Proctor Project, CASTRO

Valley, CA

ADDRESS: 4651 Proctor Road

Castro Valley, CA 94546

LAT/LONG: 37.7191 / -122.083

CLIENT: Oreico
CONTACT: Hue Tran
INQUIRY#: 3298537.5